

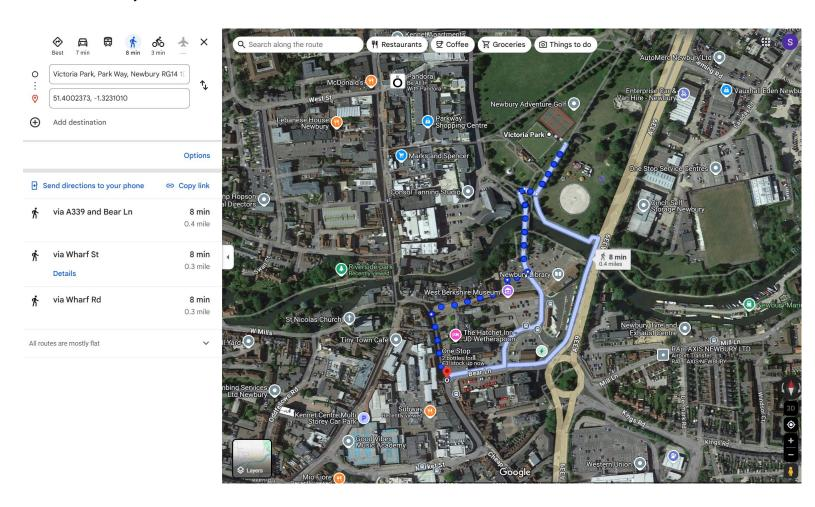
KEY - AMENITY AND PLAY SPACE IN NEWBURY

- 1. Victoria Park & Victoria Park Playground
- 2. Northcroft & Goldwell Parks and Playground
- 3. Greenham Gardens and Play area
- 4. City Recreation Ground & City Playground
- 5. Stroud Green Park
- 6. Green Park
- 7. Kennet and Avon Canal Walk/ Newbury Lock
- 8. St George's Recreation Ground **Distances**:
- 1.From Bear Lane junction to Victoria Park 0.3 miles/ 8 min
- 2.From The Newbury Pub to Northcroft/ Goldwell Park - 0.5 miles/ 12 mins
- 3. From Bear Lane junction to Greenham Gardens and Play Area -0.4 miles/8 mins
- 4.From The Newbury to City Recreation Ground & City Playground-0.6 miles/ 12 mins
- 5.From Bear Lane Junction to Stroud Green Park - 0.7 miles/ 15 mins
- 6.From Bear Lane junction to Green Park 1.1 miles/ 23 mins
- 7.From The Newbury to Newbury Lock (Kennet and Avon Canal) 0.2 miles/ 3 minutes
- 8.From The Newbury to St George's Recreation Ground 0.5 miles/ 10 mins

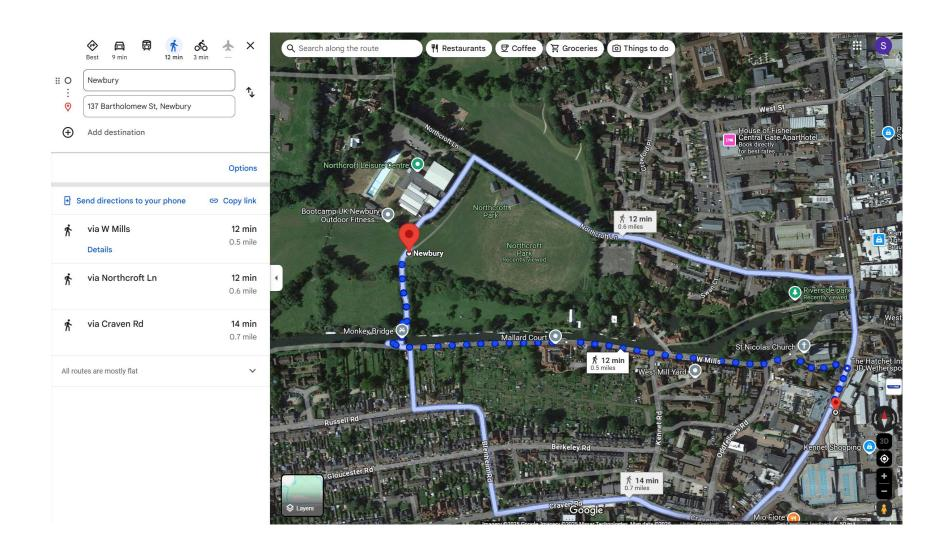
Distances:

Note that distances are taken from the Bear Lane junction for open spaces to the east, and from The Newbury Public House for open spaces to the west of the site.

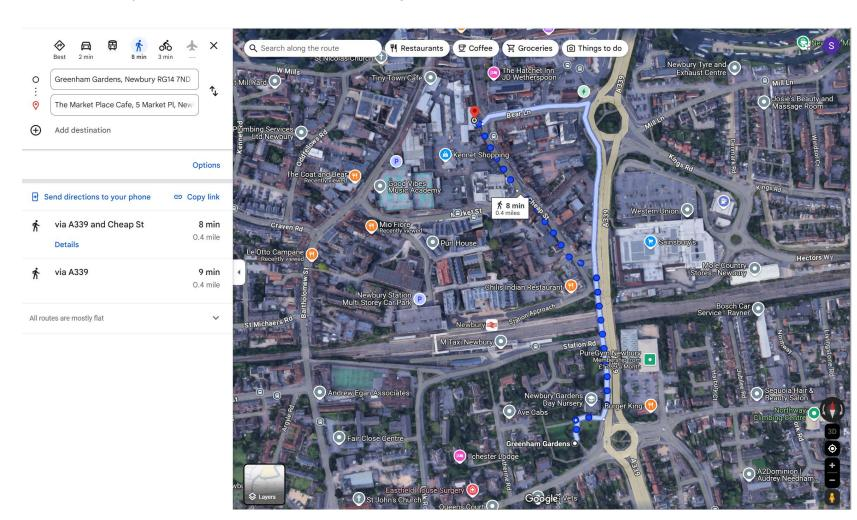
1. From Bear Lane junction to Victoria Park



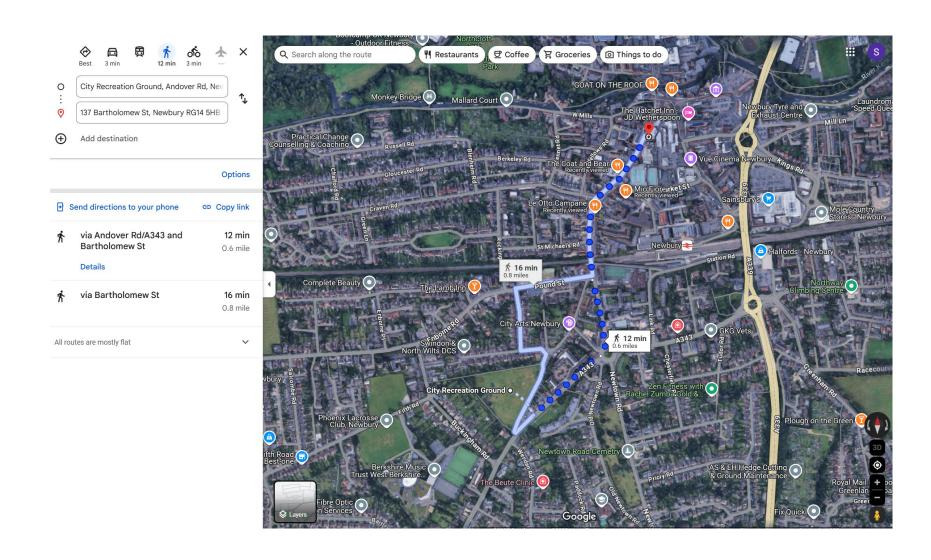
2. From The Newbury Pub to Northcroft/ Goldwell Park



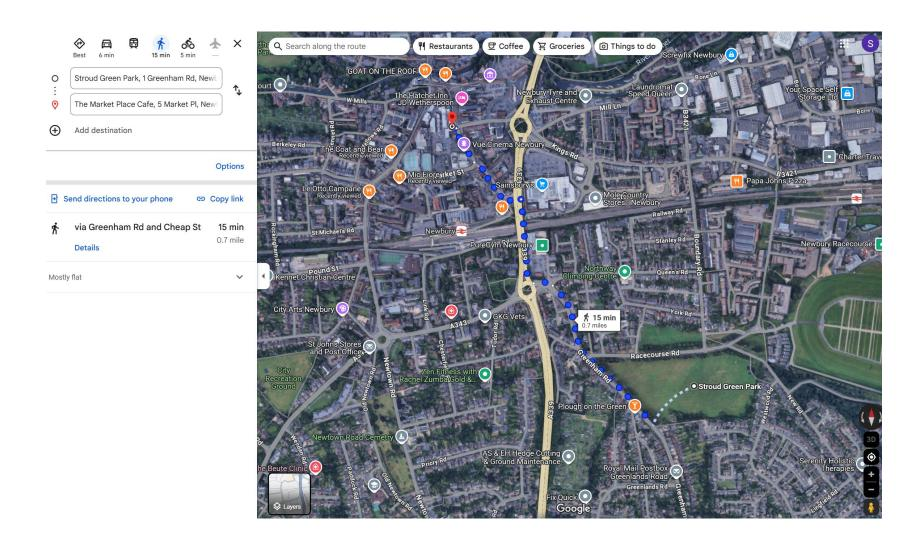
3. From Bear Lane junction to Greenham Gardens and Play Area



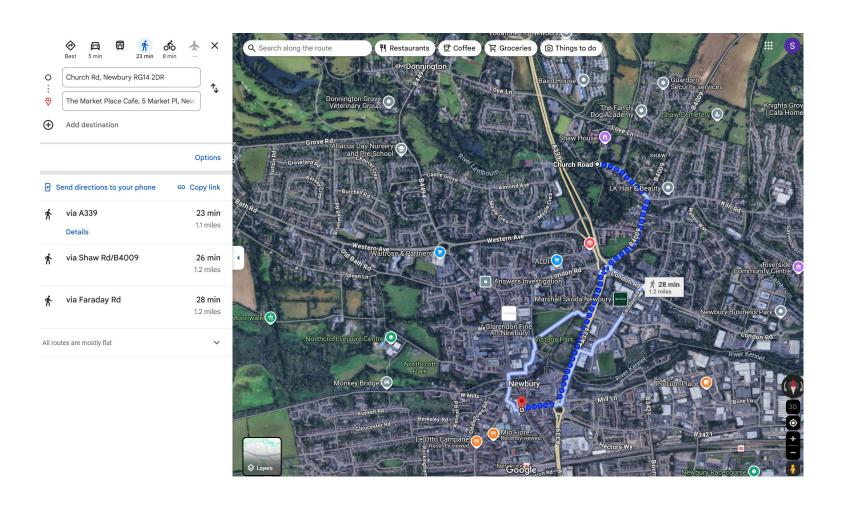
4. From The Newbury to City Recreation Ground & City Playground



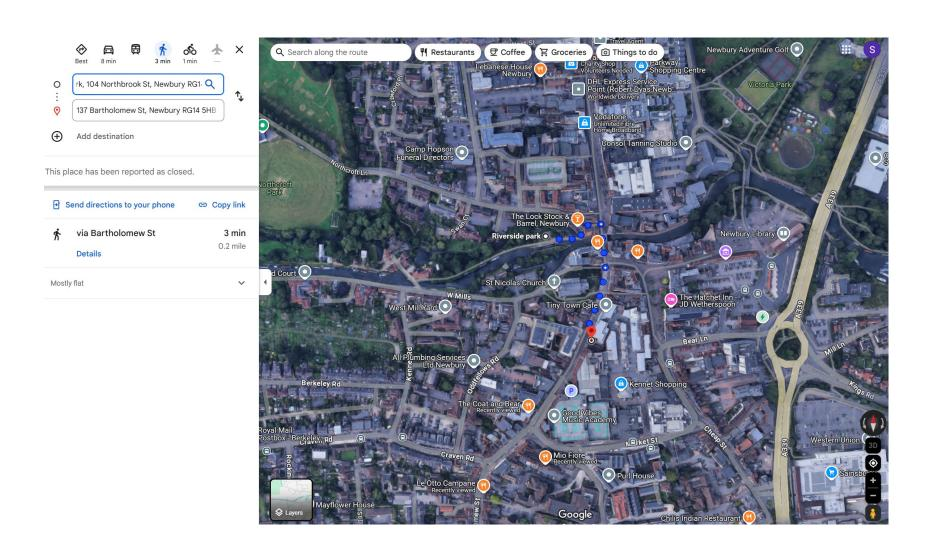
5. From Bear Lane Junction to Stroud Green Park



6. From Bear Lane junction to Green Park



7. From The Newbury to Newbury Lock (Kennet and Avon Canal)



8. From The Newbury to St George's Recreation Ground

