Walking in Sulham

2024











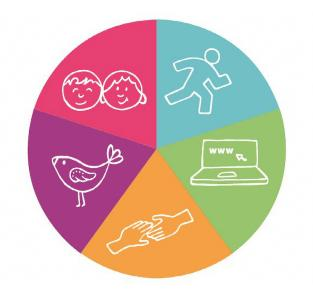
Five Ways to Wellbeing

There are lots of free and meaningful things that we can all do every day that will improve our mental health and wellbeing.

We want to encourage you, your community and local organisations in West Berkshire to adopt the Five Ways to Wellbeing. Explore this map for tips on how you can do this:

- 1 Connect
- 2 Keep learning
- 3 Be active
- 4 Give to others
- 5 Take notice

Why not commit to achieving your 'five a day' and improve your mental health and wellbeing? There are lots of ways you can do this in Berkshire <u>here</u>.




1. Connect

Wellbeing Walks

We offer free, regular, led <u>Wellbeing Walks</u> for people of all abilities. Our walks are friendly, welcoming and empowering and they are a great opportunity to explore the outdoors, discover new places and meet new people.

Our walk leaders are trained volunteers who are on hand to provide encouragement and support to walkers of all abilities.

The walks are free and easy, ranging from 30 to 90 minutes. Some walks stop for coffee afterwards in a nearby cafe; a good opportunity to socialise and relax after the walk.



2. Keep Learning

Sulham, meaning 'Gully Home' in Anglo-Saxon, fits the village's close proximity to the river. The area is framed by Sulham Woods, a Site of Special Scientific Interest.

Local landmarks were erected and connected heavily, thanks to the Wilder family from 1712.

St Nicholas' Church

Reverend John Wilder may have been inspired by his travels through Italy before extending this charming 13th century church in 1875. Its interior includes an original 1733 font and Tudor-Gothic pulpit dating back to its original build.

Sulham Woods

Made up of rolling hills and chalk pits, you can find Broadleaved, mixed and yew woodland and lots of bluebells in the spring months. The trail through this beautiful countryside meets Tidmarsh where you can visit the 12th century old thatch inn, The Greyhound.

Wilder's Folly

Found in Nunhide near the village of Sulham, this decorative building stands proud atop Nunhide Hill. Built by Reverend Henry Wilder (1744 - 1814) which he could see from his home, Sulham House. You can still see this landmark through the arch of the Folly.

Sulham House

Also known as Sulham hall this country house, now private flats, was once self-contained in a noble park belonging to the locally famous Wilder family.

You can also visit <u>Newbury Library</u> to access more learning resources about West Berkshire, or <u>West</u> <u>Berkshire Museum</u> to uncover more amazing moments in history.



3. Be Active

Run Together

If you're new to running, or just out of practice, there are a number of free running groups especially for beginners in West Berkshire to help you get off on the right foot. These are organised in partnership with <u>Run Together</u>.

The weekly sessions are fun, friendly, and free of charge, taking place in parklands and open spaces. They're suitable for complete beginners or those who've been inactive for a while - you just need to wear some comfortable clothing and trainers to join in.



4. Give to others

There are so many opportunities in Sulham Valley to give to others, which as one of the Five Ways to Wellbeing has been proven to create feelings of happiness. This can be volunteering like the walk leaders of our <u>wellbeing walks</u> who arrange and run their own regular walk. Or backstops and mid markers who help manage the groups when they grow as keeping a team of 20 walkers together at all different paces can be a challenge.

With various roles across Berkshire available, you may like to consider volunteering yourself. Explore the opportunities we have available on our <u>website</u>, from library assistants to community IT support.

The wellbeing walks community often become good friends and build their own network of support and encouragement which also helps people with staying connected. By using the beautiful pathways of West Berkshire we protect them and they are secure for future generations.

Remember your day forever - capture yourself or your group on your walking route with a photo near your favourite view or rest stop! We love to see your photos on our <u>Instagram page</u>. Tag us @westberkshire.

5.Take notice

It can be hard to turn away from our busy lives and pause, and enjoy the moment we are in. There are places in Sulham where you can practice this such as Sulham Woods alongside the spring bluebells or amongst the trees, and beneath the arch of Wilder's Folly.

Walking is such a good way to get close to nature. Sulham is near the river where you can enjoy the sound of rushing water and the sights of dragonflies and ducks, the slow movement of a canal barge and the shapes it makes in the water.


Focusing on details helps us to access a sense of calm through taking notice.



Walking in Sulham

Walk to improve your health, your mind and your environment. Here are a few places in Sulham you can walk to visit.

- 1 Sulham Dovecote (Wilder's Folly)
- 2 Sulham Woods
- **3** Sulham House
- 4 St Nicholas Church



Accessible Walking

West Berkshire Council is committed to enabling and improving access for all. This map may be available in other formats upon request to the Council on publichealthandwellbeing@westberks.gov.uk.

For further information about access for people with disabilities, email <u>info@westberks.gov.uk</u> or visit <u>www.westberks.gov.uk</u>.

Disclaimer

Care should be taken on all routes. The Highway Code and the usual rules of road safety should be observed.

Extreme caution is advised when near water and railway lines, especially with young children.

Whilst we try to ensure the accuracy of all routes, we do not accept liability for any use made of them by you.

The routes are intended as a guide only, neither the Council nor any officer or agent of the Council will be legally responsible for any inaccuracies.

Routes and paths shown on the map are not necessarily rights of way. Some routes may only be open during business hours of the premises they serve.

Contact

If you would like more information on the walking routes in Berkshire or would like to get in touch, please contact us at

West Berkshire Council 01635 551 111

publichealthandwellbeing@westberks.gov.uk

Copyright

Based upon the Ordnance Survey data with the permission of the controller HMSO Crown Copyright Unauthorised reproduction infringes copyright and may lead to prosecution or civil proceedings. © Crown copyright and database rights 2024. West Berkshire District Council AC000819192.



